

## **Today's Topics**

- Freight- Includes the roadways, railroads, ports, airports, pipelines and the connectivity of this multimodal network.
- Freight Goals and Objectives- National and draft State goals and objectives. Relationship to implementing National Performance Management Measures-Freight reliability targets, safety, etc.
- Why is Freight Planning Important?
  - ✓ Quality of Life- jobs, products and goods
  - ✓ Economy
  - ✓ Providing well operating infrastructure for ports, airports, railroads, pipelines, and roadways help businesses thrive and compete.
  - ✓ Connecting NH to the World
- National Highway Freight Network (NHFN) in NH- Critical Rural Freight Corridors (CRFC) 150 miles allowed and Critical Urban Freight Corridors (CUFC) 75 miles allowed.
- Next Steps





## Why Do We Need a Freight Plan?

#### **Funding**

 Each state required to develop State Freight Plan in order to access National Highway Freight Program (NHFP) funding and obligate freight formula funds

#### Freight Investment Plan

 If obligating NHFP funds for a freight intermodal or freight rail project, project must be included in fiscally constrained freight investment plan

SUMMARY OF APPORTIONMENTS AUTHORIZED FOR FISCAL YEAR (FY) 2017
FEDERAL-AID HIGHWAY PROGRAM APPORTIONMENTS UNDER THE FIXING AMERICA'S SURFACE TRANSPORTATION (FAST) ACT
BEFORE SEQUESTRATION; BEFORE PENALTIES; BEFORE POST-APPORTIONMENT SET-ASIDES (Last Updated February 8, 2017)

	STATE	NATIONAL HIGHWAY PERFORMANCE PROGRAM	SURFACE TRANSPORTATION BLOCK GRANT PROGRAM	HIGHWAY SAFETY IMPROVEMENT PROGRAM *	RAILWAY- HIGHWAY CROSSINGS PROGRAM	CONGESTION MITIGATION & AIR QUALITY IMPROVEMENT PROGRAM	METROPOLITAN PLANNING PROGRAM	NATIONAL HIGHWAY FREIGHT PROGRAM	TOTAL
NE	EW HAMPSHIRE	95,206,408	47,666,376	9,297,647	1,150,000	10,469,878	1,595,826	4,566,653	169,952,788

\*Note: Reflects \$3,500,000 takedown for certain safety-related activities

Source: https://www.fnwa.dot.gov/fastact/comptables/table11p1.cfm





## **State Freight Advisory Committee (SFAC)**

#### Members

- 1. Manchester Airport Authority
- Associated General Contractors of NH
- 3. Associated Grocers of New England
- 4. Eagle Warehousing
- 5. Federal Highway Administration (FHWA) NH Division
- 6. NH Motor Transport Association
- 7. NH Municipal Association
- 8. NHDOT Division of Aeronautics, Rail & Transit
- 9. NH Port Authority
- 10. Pan Am Railways
- 11. Rockingham Planning Commission
- 12. Southwest Regional Planning Commission
- 13. State Police Commercial Vehicle Enforcement (Troop G)



## **Public Outreach Efforts**

#### State Freight Advisory Committee (SFAC)

- ➤ SFAC #1 June 8, 2017
- ➤ SFAC #2 Nov 14, 2017
- SFAC # 3- March 21, 2018

#### **Public Open House**

- $\rightarrow$  #1 Nov 15, 2017 20 people in attendance
- # 2- March 22, 2018 in Claremont
- #3- Spring 2018 in the Berlin area
- # 4- Late Spring/Summer 2018 in the Portsmouth area

#### State Freight Summit (FS)

- Freight Summit # 1- March 22, 2018 in Claremont
- Freight Summit # 2- Late Spring/Summer in the Portsmouth area

#### Online Freight Survey

Poll closed on Dec 11, 2017

#### Stakeholder Interviews

Conducted by WRA (consultant)



## **DRAFT NH Freight Plan Goals & Objectives**


National Multimodal Freight Policy Goal Areas	New Hampshire Long Range Transportation Plan Goal Areas	DRAFT Goals & Objectives			
Infrastructure & Operational Improvements Reliability	System Preservation &     Maintenance	Maintain and improve existing infrastructure to provide safe, convenient, and reliable operations along the freight transportation network			
Safety, Security, Efficiency, Resiliency	<ul><li>Safety</li><li>Security</li></ul>	Promote the safety and security of freight infrastructure for all transportation modes			
State of Good Repair	• System Preservation & Maintenance	Achieve and maintain a state of good repair on priority freight corridors			
Innovation & Advanced Technology	<ul> <li>Land Use – Transportation Integration</li> <li>Stewardship of Public Resources &amp; the Transportation System</li> </ul>	Determine innovative and advanced technologies along with improved land use planning practices to meet future freight demands			
Economic Efficiency	<ul> <li>Stewardship of Public Resources &amp; the Transportation System</li> </ul>	Support freight transportation improvements that encourage economic vitality			
Movement of Goods	Mobility & Modal Choice	Improve system reliability and resiliency for the connections between New Hampshire and the National and International freight system			
Multi-Jurisdictional Planning	Coordination & Collaboration	Encourage multi-jurisdictional coordination to create partnerships and develop funding opportunities for the freight transportation network			
Environmental	• Fnyironment & Public Health	Increase the energy efficiency of freight transportation and seek investments that reduce the impacts of the movement of freight on the			

## **Information Gathering**

- RPC Plans and data
- Other Plans and Studies- Rest Area Study, Granite State Futures
- Existing Deficiencies and Restrictions Weight limits, limited clearance, steep grades, truck prohibitions, bottlenecks, red list bridges, pavement conditions
- Trends
- Commodities Flow data (TRANSEARCH, STB Waybill, other)
- Public Involvement- On-line survey, 2 Open Houses, Freight Summit, 3 SFAC meetings, Stakeholder Interviews
- NHDOT Plans and data- State Rail Plan, State Airport Plan, Traffic Data, Pavement conditions, bridges conditions, etc.



## **Project Background**






A Report Summarizing Results for Tasks 307 and 405 for the FF 2014-2015 SWRPC Unified Planning Work Program



Final Importance Mt. 2015
The properties of this report has been placement as per tilensing prophily to the Indianal Rightony
destinations and efficiency the Tomas Education and S.S. Septement of Transportation, under the State
Theology and Indiana Theory S. Contract of The S.S. S.S. Coll. The entires of pulls report to the
assembly dyfelial feature or place of the State processor of Transportation
assembly dyfelial feature or place of the Statement of Transportation







This suppose to this copies of disorders on large defect confloral and they then could one about model that is a suppose that they are the company and the another three persons about more persons and the could accorder of colorization and one of the company and outside the could be company and outside the colorization and the could be company and outside the colorization and the color

Breadle Cristia destinate MAR. Personal design continues of the market are market as an additional accordance of the properties of the separation of the sep

Bet black gib to glockline or direct hearman present propose of lockline bile to be part in a propose of the box height of lockline that are care and while present may find a supplier, comparing replactions on their 10 report of the silvent by inour more of the capital regularization points and that the content to a supplier, by part of the removing position of PROS in the lock that it is also supplied as the content and the content of positions of PROS in the lock that it is also supplied as the content and the content of positions and proposed as the Content of Lockline and Thought and account only on the Chapter of the content of the Content of Co

To develop the recent Service State Halves and not Access Selection in the SEAS in the count 6-15 central or the contribute, frames, service, contribute development, standard contributes and development of the Contributes and contributes assistance of the contributes of the contributes assistance of the contributes and contributes assistance of the contributes as a section of the contributes as a section

Rombe 1 //III



#### **Documents Reviewed**

- NH Long Range Transportation Plan (2010)
- NH State Rail Plan (2012)
- Granite State Future: Statewide Existing Conditions and Trends Assessment (2013)
- (9) RPC Regional Plans (2014-2015)
- A Profile of Freight Transportation in Southwest New Hampshire (2015)
- NH State Airport System Plan (2015)
- Statewide Rest Area and Welcome Center Study (2016)
- Past TIGER / FASTLANE Grant Applications (2009-2016)



## Freight Plan will develop an understanding of:

- The types and routes of freight travel within, out and through NH;
- Commodity/economics data;
- Congestion/ travel delay data;
- Improved mode-share details;
- The role of NH's freight system within the larger regional/national and international freight system;
- Multimodal Freight Areas of Need
- Identify routes for the National Highway Freight Network (NHFH),
   Critical Urban Freight Network (CUFN) and Critical Rural Freight Network (CRFN)
- Projects and policies to improve freight access and mobility
- Areas of prioritize freight investments

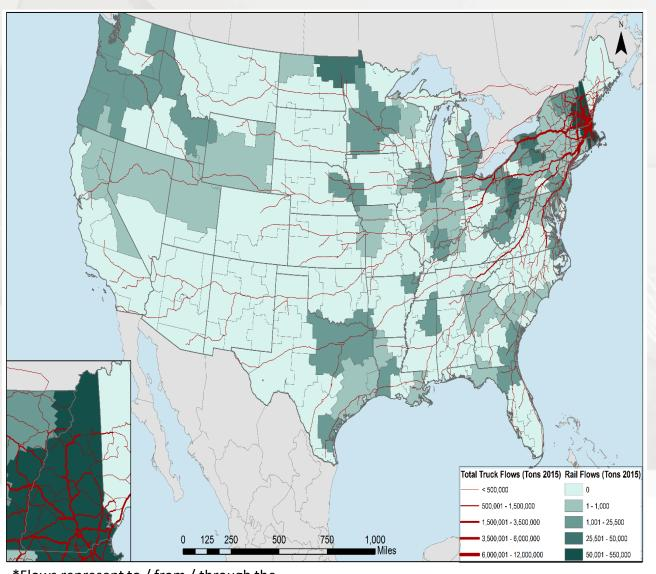


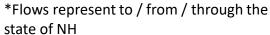
## **Freight Facts**

- Product delivery from where arrived/produced to consumers. Supply chain graphics.
- Trucks are used to ship more than 95% of the goods in NH. Total truck tonnage anticipated to grow at an average annual growth rate of 2.6%. Regional truck traffic- MA, ME, VT, & NY
- Transportation accounts for approximately 10% of the cost of products.
- Overall, freight transportation, logistics, and distribution contributes 14,000 jobs to NH's workforce.
- The average annual salary is \$52,000 for Transportation, Warehousing & Utilities jobs in NH.
- Economy outlook (2017-2021)- Primary growth: construction (10%), leisure and hospitality (92.7%), professional & business service (2.6%) and education & health (2.1%).
- Economy driven primarily by high-tech manufacturing, retail trade, healthcare and financial services. Key industries include computers, electrical equipment, industrial machinery, plastics and paper products. Decrease/decline of manufacturing in US.
- Proximity to Boston and favorable tax environment contribute to the economy.
- NH's economy <u>exports</u> \$4.1 billion of goods and <u>imports</u> \$8.6 billion of good <u>internationally</u> (2016).
- NH's economy <u>exports</u> \$18.9 billion of goods and <u>imports</u> \$24.3 billion of goods <u>domestically</u> (2015).
- Panama Canal widening



#### 2015 Total Truck and Rail Flows\*



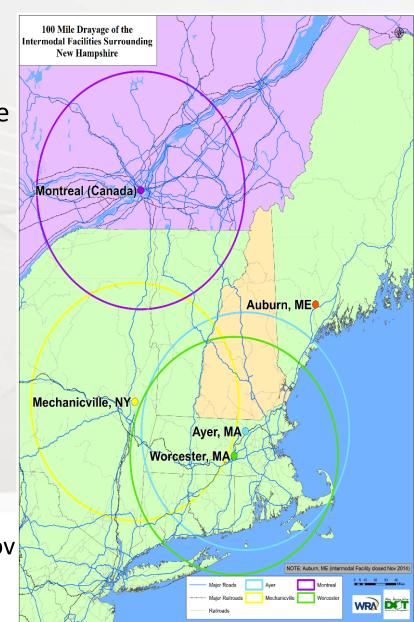




# The Importance of Good Infrastructure - RAIL

#### **Freight Rail Trends**

- Heavier Rail Cars (263K vs 286K)
- Vertical Clearance for Double Stack Service
- Rail Line Access / Abandonment
- Freight and Rail System Changes
  - Fuel Prices & Truck Driver Shortages
  - Panama Canal Widening & US Port Diversification
  - Decline in paper & other manufacturing
- Need for Intermodal Facilities
  - Drayage Movement of loaded or empty trailers or containers between railyards, ports, or shipping terminals
  - Auburn, ME Intermodal facility closed Nov 2014



Source: NH State Rail Plan 2012



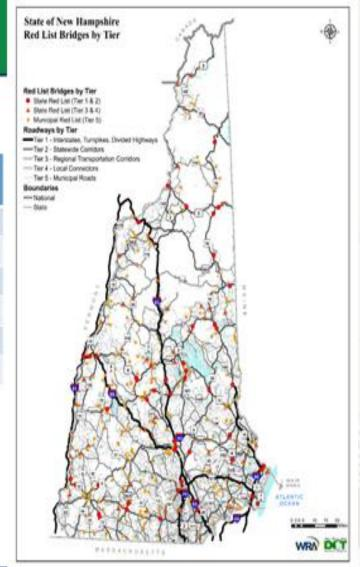
#### Men Hampshire Existing Data Review Infrastructure - Highway

#### 2016 Bridge Conditions

140 State Red List Bridges

Tiers	Roadways	Red List Bridges	%	
1	Interstates, Turnpikes, Divided Highways	17	12%	
2	Statewide Corridors	45	32%	
3	Regional Transportation Corridors	37	26%	
4	Local Connectors	33	24%	
	Other	8	6%	
	TOTAL	140	100%	

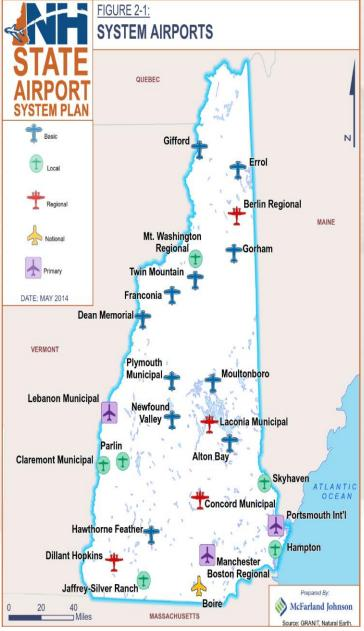
254 Municipal Red List Bridges (Tier 5)



Source: NHDOT GIS Portal - July 2017



## The Importance of Good Infrastructure - AIRPORT



#### **Cargo Service**

- Manchester Boston Regional Airport
  - Regional cargo hub for FedEx & UPS
  - Regional truck warehouses nearby
- Portsmouth International Airport
  - Handles / clears international cargo

#### **Rail Service**

- No rail service (cargo or passenger) with stops at any of the 25 public airports
- NH general aviation airports meet current cargo demands – no recommendations for cargo rail service at this time

Source: 2015 NH State Airport

System Plan



#### New Hampshire Totals for Truck, Air, Rail and Water – 2015 and 2040

	2015 Tons (000's)	2040 Tons (000's)	2015 Share of Total Tons	CAGR** 2015-2040			2015 Share of Total Value	CAGR** 2015-2040
Truck	82,443	137,953	95.39%	1.10%	75,859	145,712	90%	2.65%
Rail	3,367	4,507	3.12%	1.20%	3,338	3,427	2%	0.11%
Water	1,451	2,025	1.4%	1.30%	791	861	1%	0.34%
Air	85	136	0.09%	1.90%	6,646	11,894	7%	2.36%
Total	87,346	144,621		2.04%	86,634	161,894		2.53%

<sup>\*\*</sup>Compound Annual Growth Rate - mean annual growth rate from 2015 to 2040



Source: IHS Markit Transearch





## Freight & New Hampshire's Quality of Life

## **ONLINE CONSUMER PRODUCTS SUPPLY CHAIN**

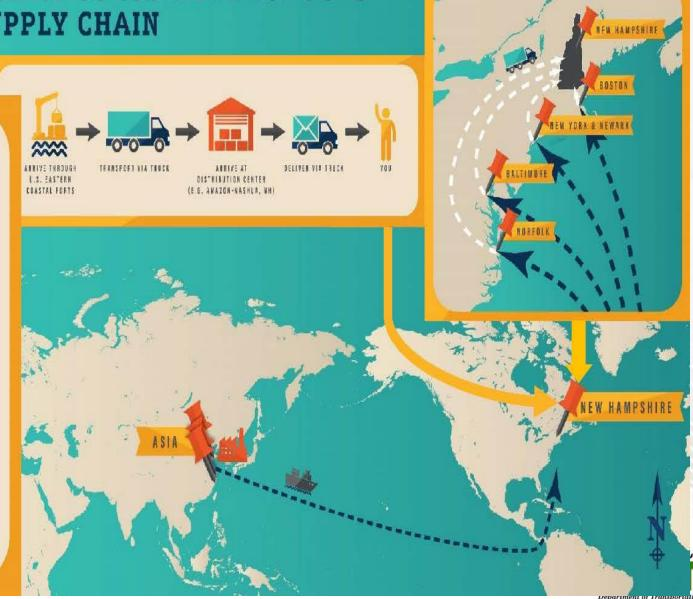
#### **FUN FACTS**

- NH imported \$1.9 billion of goods from Asia in 2016
- For imported goods traveling into North Atlantic ports, top Asian trading partners include China, India, Vietnam, & Indonesia
- From China to the eastern US coast traveling through the Panama Canal, shipment times are ~27-33 days to New York

#### Source:

(1) IHS World Trade Service Data & Internal Resources

(2) https://www.searates.com/reference/portdistance/



## Freight & New Hampshire's Quality of Life

#### LUMBER PRODUCTS SUPPLY CHAIN

## FUN FACTS FOR CHARLESTOWN, SULLIVAN COUNTY

- Home to Cushman Lumber Company and Charlestown Transfer Reload & Distribution Services
- Charlestown Transfer Facility Details
- Lumber shipments include 71k
   tons via rail and 120k tons via truck
- 22 acres
- 63k sq. ft. of covered storage
- Two (2) warehouses
- Two (2) rail spurs
- Four (4) Class I railroad connections:
  - Canadian National (CN)
  - Canadian Pacific (CP)
  - Norfolk Southern (CS)
  - CSX (CSXT)

#### Source:

- (1) NH Private Waybill Data
- (2) Transearch Data
- (3) http://www.cushmanlumber.com/Charlestown.html





# Freight & New Hampshire's Quality of Life

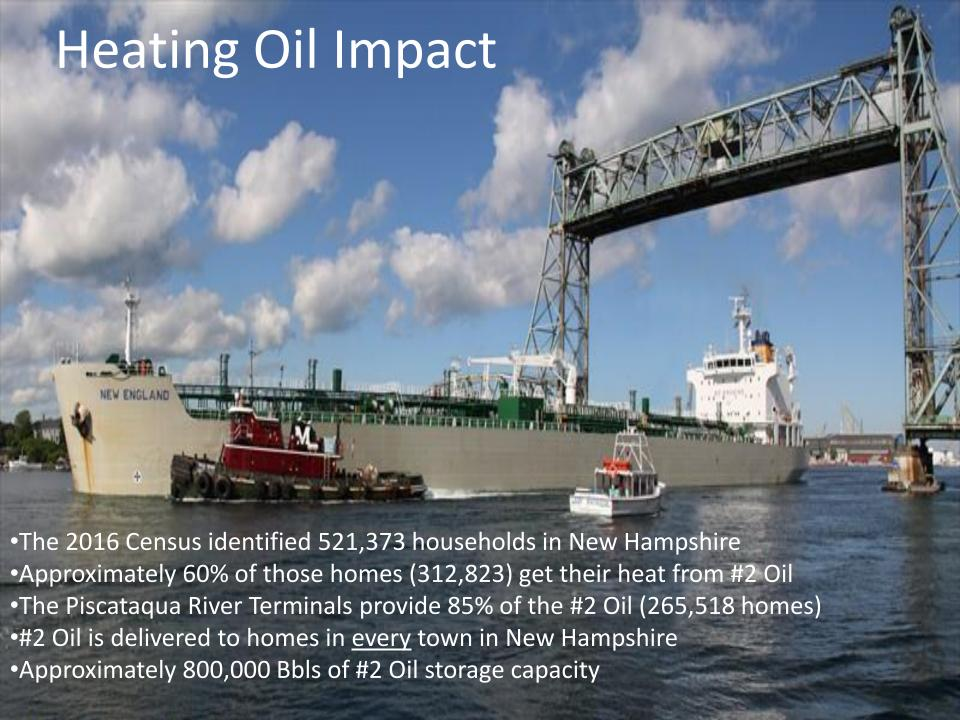
#### **FUN FACTS**

- The Sprague and Irving
   Piscataqua River Terminals
   provide 85% of the heating oil used in NH
- Regarding barrels (bbls) of #2 0il Storage:
  - Sprague (~460,000 bbls)
  - Irving (~340,000 bbls)
- Approximately 60% of all homes in NH get their heat from #2 Oil (~284,000 homes)

Source: Port of Portsmouth



HEATING OIL SUPPLY CHAIN




## LIQUID ASPHALT

2017 - 24 Petrochemical Tankers entered Portsmouth Harbor 211,900 Tons of Liquid Asphalt landed Liquid Asphalt makes up 5% of pavement – 95% aggregate Landings produce 4,283,000 tons of pavement Equates to - 3,567 MILES OF ROAD LANE PAVED (12' wide - 3" thick)



#### **ROAD DE-ICING SALT**



#### 2017

- 14 Dry Bulk Carriers discharged 509,500 tons
- NH-DOT used 225,000 tons
- 189,980 tons (85%) came from terminals on the Piscataqua River





National Highway Freight Network (NHFN)



Source: https://ops.frwa.dot.gov/freight/infrastructure /nfn/maps/nhfn map.htm (Last Update : February 01, 2017



National Highway Freight Network (NHFN)





#### Interim National Multimodal Freight Network (NMFN)

#### **Highways**

- o PHFS (I-95)
- Non-PHFS (I-89,I-93,I-293,I-393)

#### Railroads

 Pan Am Railroad (approx. 45 miles)

#### **Ports**

Port of Portsmouth

#### Airports

 Manchester-Boston Regional Airport



ATLANTIC OCEAN MASSACHUSETTS

Source: https://www.transportation.gov/freight/us-interim-nmfm-map

Last Update: April 28, 2016

(Establishment of Interim NMFN Guidance Publication 06/06/16)

## **Next Steps**

What roads in your region and in the State should be considered for including in the National Highway Freight Network (NHFN), including urban and rural roads?

✓ National Highway Freight Network (NHFN) in NH- Critical Rural Freight Corridors (CRFC) 150 miles allowed and Critical Urban Freight Corridors (CUFC) 75 miles allowed.

Consider the following and the discussion with the RPCs on April 12, 2018. Comments due to NHDOT by June 30, 2018.

- ❖ Commodity Flows- Top Highways (I-93, I-293, US 3, NH 13, NH 125, NH 101)
- Pavement Conditions
- \* Bridge Conditions (red list, bridge restrictions, low clearance)
- General need for east-west corridors
- ❖ Bottlenecks and congested areas (I-95, I-93, Everett Turnpike, Route 101 east of Manchester)
- Roadway upgrades
- Various rail upgrade needs
- Public comments related to congestion, safety, infrastructure, intermodal issues, and other freight concerns
- On-line survey comments- traffic congestion & safety, intermodal connections, infrastructure, and other freight concerns
- ❖ Data layers- crashes, truck volumes, MPO Identified projects, NHDOT identified project, UZA boundaries, Ten Year project locations and etc. 

  New Hampshire

Department of Transportation

## **Questions?** Comments?

Lucy St. John, Senior Planner

P: 271-8732

E: Lucy.Stjohn@dot.nh.gov

