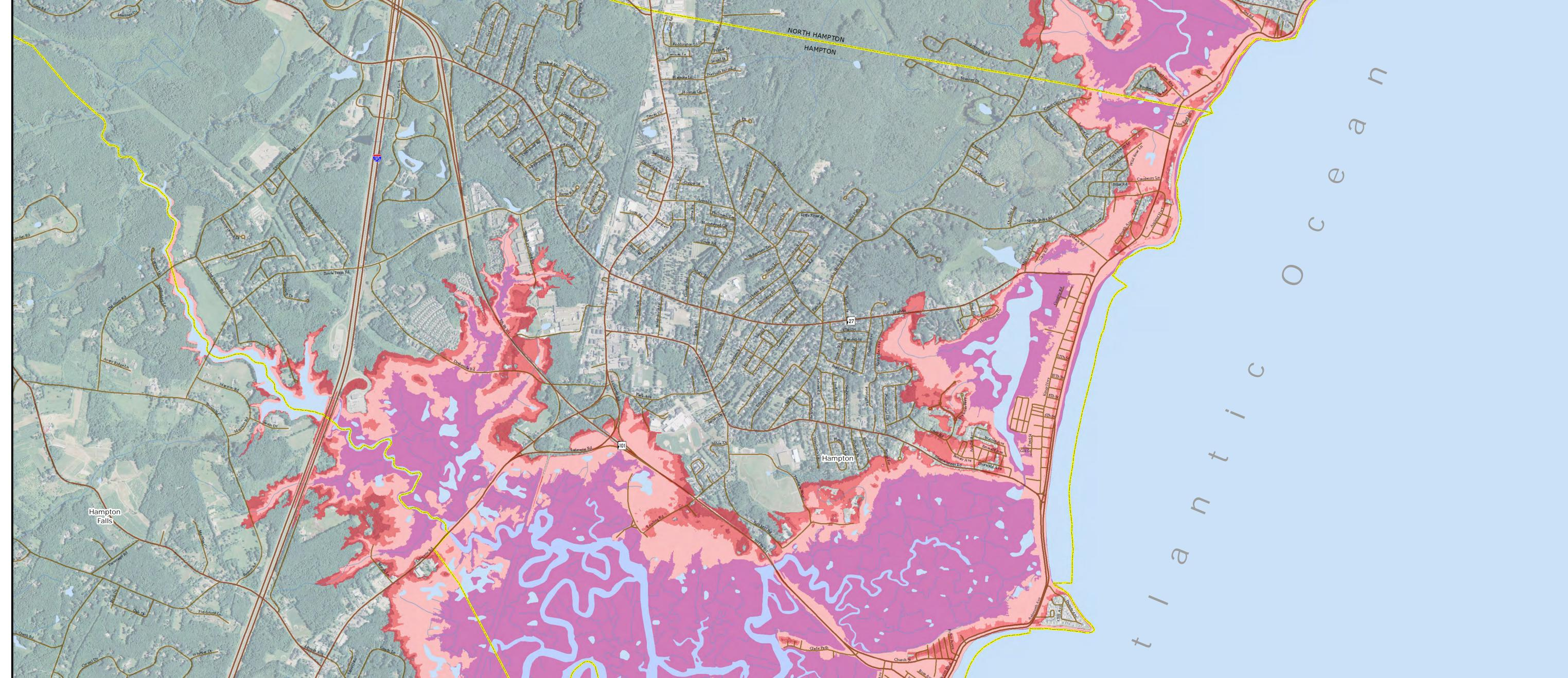
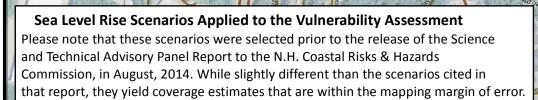
Extent of Projected Tidal Flooding Sea-Level Rise 1.7', 4.0', 6.3' + Storm Surge Coastal New Hampshire - South

Map 2S

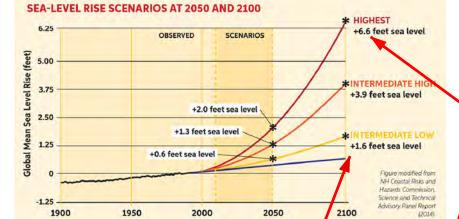


0



HAMPTON FALLS

SEABROOK



the Science ds os cited in g margin of error.

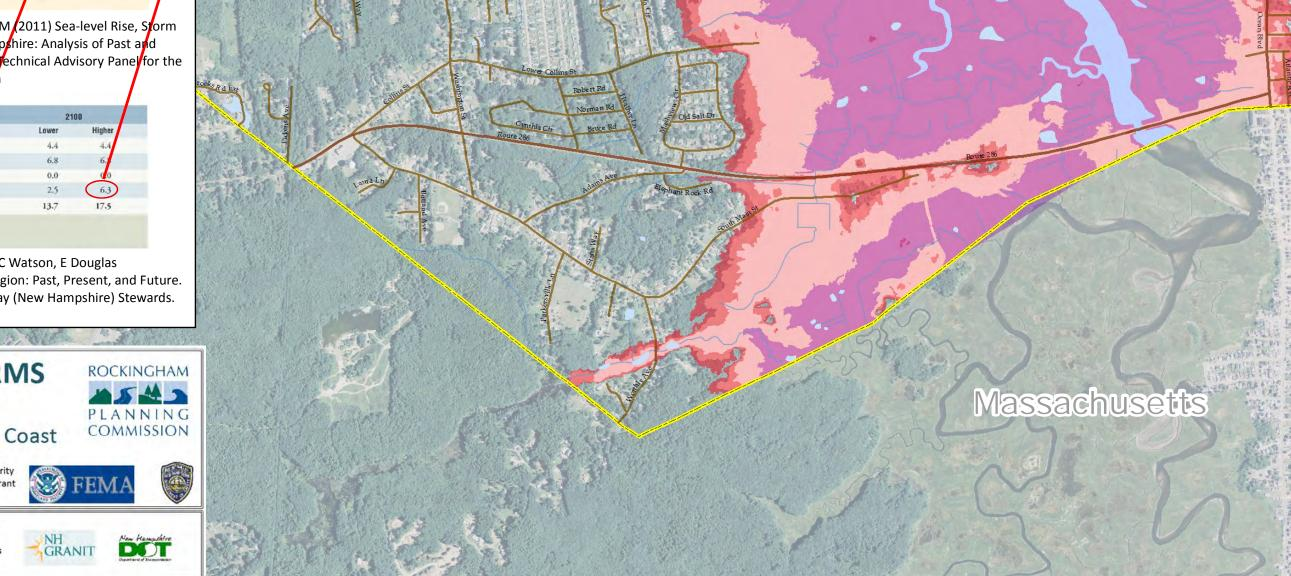
Wake CP, Kirshen P, Huber M, Knuuti K, and Stampone M (2011) Sea-level Rise, Sform Surges, and Extreme Precipitation in Coastal New Hampshire: Analysis of Past and Projected Future Trends, prepared by the Science and Technical Advisory Panel for the New Hampshire Coastal Risks and Hazards Commission



Wake CP, E Burakowski, E Kelsey, K Hayhoe, A Stoner, C Watson, E Douglas(2011) Climate Change in the Piscataqua/Great Bay Region: Past, Present, and Future.Carbon Solutions New England Report for the Great Bay (New Hampshire) Stewards.



Additional funding, support and data provided by the U.S. Department of Transportation, Federal Highways Administration, New Hampshire Department of Transportation and New Hampshire GRANIT-Earth Systems Research Center, University of New Hampshire.



Extent of Sea-Level Rise of 1.7 feet with Storm Surge Extent of Sea-Level Rise of 4.0 feet with Storm Surge Extent of Sea-Level Rise of 6.3 feet with Storm Surge 5 Approx. MHHW - Tidal Extent 📁 Мар Кеу Major Roads Waterbodies Local Roads Approx. MHHW - Tidal Extent 2014 NAIP 1 Meter Aerial Photo Town Boundaries 0.25 0.5 1.5 0