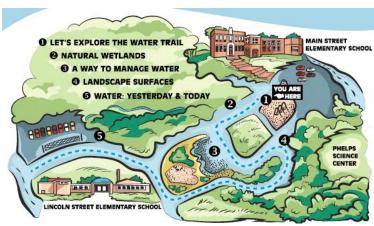


## **Exeter Water Trail**

## **Explore the Exeter Water Trail**

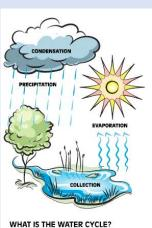
The Exeter Water Trail is an educational installation on the campuses of the Main Street and Lincoln Street Elementary Schools. The Trail consists of a series of five signs located at various landscape features that illustrate concepts relating to water. Topics such as stormwater runoff, water quality, flooding, watersheds and the water cycle are displayed in brightly colored graphic images and narrative explanations.



Learn about water! It's everywhere – above ground and below ground!

## **Water Trail Activity Sheet**

Use the interactive Water Trail Activity Sheet to discover answers to these questions:

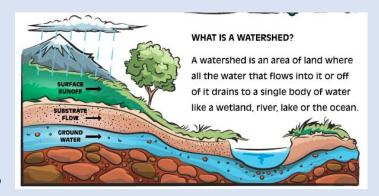


The water cycle, also known as the hydrologic cycle, describes the movement of water on, above, and below the surface of the Earth.

What is the water cycle? What is a watershed? Why are wetlands important?

What is an urban watershed? What is a "man-made" wetland?

How is stormwater managed above and below the ground?



What is stormwater?

Why do we need to manage stormwater? What is porous pavement?

> Download a printable copy of the Water Trail Flyer and Map here

The Exeter Water Trail is open to the public during non-school hours and weekends.





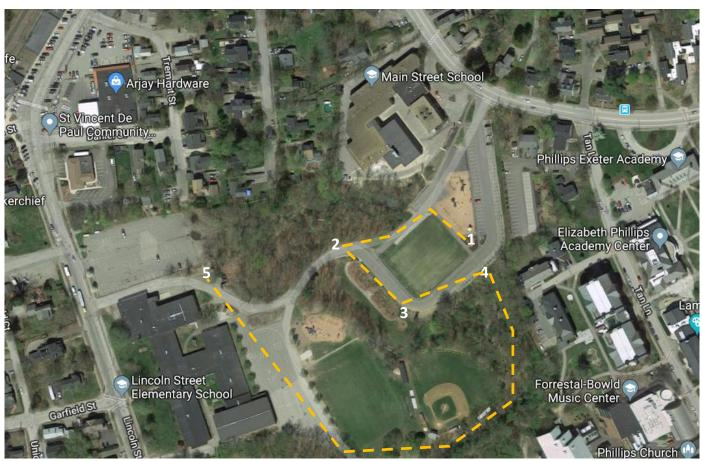


## WATER TRAIL MAP

Main Street Elementary Schools and Lincoln Street Elementary School

Follow the *rain drop markings* on the pavement and the *way finding markers* along the Nature Trail to view the 5 Water Trail signs.





Explore the Water Trail signs to find out how water works in 5 different ways on the landscape!

- 1. Watershed and Water Cycle
- 2. Natural Wooded Wetland
- 3. Constructed Gravel Wetland
- 4. Porous Pavement
- 5. Underground Stormwater Systems